Ringstead Neighbourhood Plan Views Assessment 2024

-

Table of Contents

INTRODUCTION	1
VIEWS ASSESSMENT	6
VIEW 1:-EAST AND WEST SIDES OF PEDDARS WAY NORTH	6
VIEW 2: TO THE NORTH OF HOLME ROAD	9
VIEW 3: WIDE VIEWS FROM SOUTH OF HOLME ROAD	12
VIEW 4: WEST FROM GEDDING'S FARM	15
VIEW 5: EAST FROM SOUTH OF GEDDING'S FARM	18
VIEW 6: SOUTH SIDE OF FOUNDRY LANE	21
VIEW 7: SOUTH SIDE OF DOCKING ROAD OPPOSITE EAST END FARM	24
VIEW 8: NORTH FROM PEDDARS WAY SOUTH	27
VIEW 9: SOUTH FROM BURNHAM ROAD TOWARDS DOCKING ROAD	30
VIEW 10: NORTHEAST FROM DOCKING ROAD LOOKING TOWARDS BURNHAM ROAD	32
VIEW 11: NORTH FROM BURNHAM ROAD	34
VIEW 12: NORTH FROM SEDGEFORD ROAD TOWARDS THE CHURCH	37

Introduction

The West Norfolk Landscape Character Assessment¹ identifies that the Neighbourhood Development Plan area falls within the 'Rolling Open Farmland' character area. The assessment describes the visual character of Ringstead:

"The northern half of the area is within Norfolk Coast National Landscape . There are few strips or areas of woodland to break up the long expansive views across the patchwork of irregular (predominantly arable) fields. Straight, well-maintained hedgerows delineate the field boundaries. Outside Ringstead scattered isolated dwellings and farmsteads dominate settlement character. These are accessed by the straight narrow country lanes that criss-cross the fields. A few footpaths and tracks including the Peddar's Way and Norfolk Coastal Path also dissect the fields in straight lines and often following field boundaries. There is a strong sense of isolation and tranquillity throughout the character area."

The assessment also states the inherent landscape sensitivities are:

- Landscape setting of Ringstead.
- Distinctive combinations of traditional building materials within small village settlements.
- Strong sense of tranquillity and isolation throughout the area.

The assessment gives planning advice to ensure any new appropriate development must respond to the historic settlement pattern and is well integrated into the surrounding landscape, sensitive to the prominent skyline within the character area and conserves the landscape quality of the existing landscape setting and its remoteness and tranquillity.

A large part of the Neighbourhood Development Plan area, including the main settlement, falls within the Norfolk Coast National Landscape formerly known as an National Landscape (National Landscape), see **Figure 1**. The National Landscape was designated in 1968 and includes the greater part of the remaining unspoiled coastal areas between the Wash and Great Yarmouth. The Norfolk Coast landscape displays a striking diversity of scenery, embracing a rich mix of coastal features and contrasting inland agricultural landscapes, of which are influenced by the proximity of the sea.

¹ KLWN Landscape Character Assessment, Final Report March 2007, Chris Blandford Associates

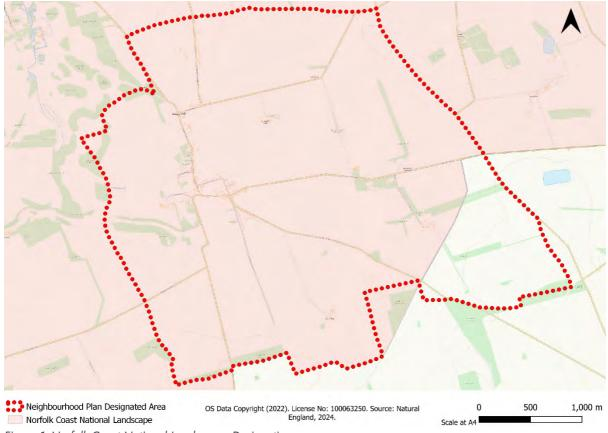


Figure 1- Norfolk Coast National Landscape Designation

As set out in the Norfolk Coast National Landscape Integrated Landscape Guidance-Rolling Open Farmland (2021)², Ringstead inherent landscape sensitivity is:

- Long views across open farmland this is a relatively undeveloped rural landscape with little scope for mitigating impacts of built development or tall structures
- Views from the Norfolk Coast Path are particularly important
- The network of hedgerows which defines the structure of the landscape demarcating field and road boundaries is important both visually and as an ecological network
- Remnant areas of chalk grassland are of high ecological value

Much of the character and quality of the Norfolk Coast National Landscape can be attributed to the contrasts which arise from its diversity. The designation helps to protect the natural features, but also settlements and working environments that are distinctive characteristics of the countryside. The designation allows for sustainable development, in ways that further enhance the character of the area. The Norfolk Coast National Landscape

² Integrated-landscape-character-Part-5-Rolling-Open-Farmland.pdf (norfolkcoastaonb.org.uk)

Management Plan 2019-2024³ sets out five themes in the plans followed by objectives and policies. The five themes are:

- Landscape, biodiversity, and geodiversity
- Built and historic environment
- Farming, forestry, and fishing
- Sustainable communities
- Access and recreation

Under the section "Landscape, biodiversity, and geodiversity" in the Management Plan (2019-2024) the importance of the diverse Norfolk Coast landscape is introduced. One important objective is set which can be considered when assessing the important local views: *OL1- The integrity and diversity of the area's landscapes and seascapes will have been maintained and preferably enhanced, assessed with reference to the Integrated Landscape Guidance for the National Landscape .*"

All views presented in this assessment and within the Neighbourhood Plan (2022-2036) are within the Norfolk Coast National Landscape designation as shown in **Figure 2**.

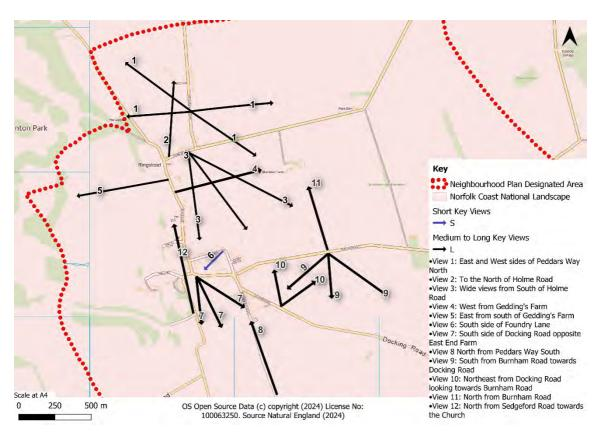


Figure 2- Norfolk Coast National Landscape Designation and Key Views in Ringstead

³ The Norfolk Coast National Landscape Management Plan (2019-2024). Source: <u>Norfolk Coast area of</u> <u>outstanding natural beauty</u>

It is proposed that these special views, 12 in total, are afforded protection within the Neighbourhood Plan. During 2021 the community identified the most important local views and the reasons why these are special. This document provides the evidence to support these views being included within the neighbourhood plan.

A set of criteria was used to identify such views:

- a) Accessible from a public space;
- b) A good reason for its inclusion within the Neighbourhood Plan which may relate to its recreational value, conservation interest, scenic quality, rarity or planning history; and
- c) Have a specific reason for being important to the community.

A map of the eight views is below, followed by details in relation to each of them. The views have been separated into short and medium/long views for readers to understand the extent of the view. Whilst the arrows of the views should not be taken as an indicative length it gives the understanding that from each standpoint the view can be seen from either a short to long distance.

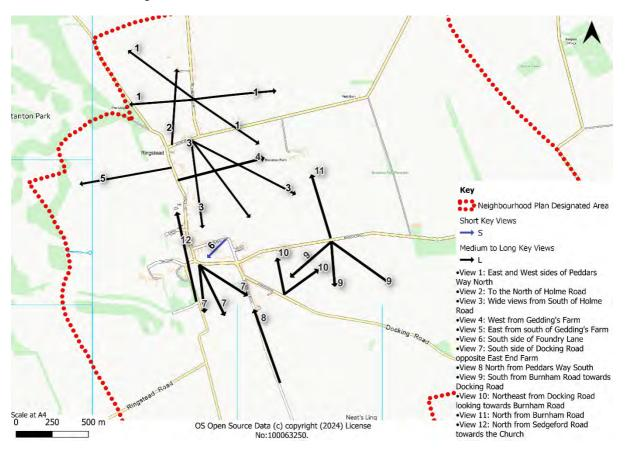


Figure 3- Important Key Views in Ringstead (Short to Medium/Long Views)

In the next section is the views assessments and detail given for each View identified on Figure 3.

Views assessment

View 1:-East and West sides of Peddars Way North





Specific location of	Wide views from the east side of Peddars Way North on
the viewpoint	the footpath looking in nearly a 360-degree angle.
Description and	The view to the west is across open arable land towards
purpose	the densely wooded Hunstanton Park, to the east again is
	across open arable land looking into the National
	Landscape Rolling landscape. Looking Northwest from this
	location you can see the spectacular view of the sea in the
	distance.
Direction of the view	Nearly 360-degree angle- Looking Northwest, West and
	East
It the view publicly	Yes, from the footpath on the east side of the road.
accessible?	
Quality of the view –	View is looking over open arable land and in the distance
condition	the sea.
Planning history	None
Scenic quality of the	The quality of the view is conserved under the Norfolk
view	Coast National Landscape and is considered to be Rolling
	Open Farmland.
Does this view fall	The view falls within the Norfolk Coast National Landscape
within any landscape	which conserves the protection of natural features and
designations e.g.,	distinctive characteristics of the countryside ⁴ . As the NPPF
National Landscape ?	

⁴ Planning and Development on the Norfolk Coast - Norfolk Coast Partnership (norfolkcoastaonb.org.uk)

	(2021) Para 176 ⁵ confirms National Landscape S have
	equal status to national parks in terms of their landscape
	quality so should be given great weight in conserving and
	enhancing the beauty of the views.
What national and	This view falls within the National Character Area: 76 North
local character area	West Norfolk which has a very open rolling topography. It
type does this view	is very important for agriculture with large scale arable and
fall within?	grassland landscape.
	This view falls within the local character area Rolling Open
	Farmland (ROF), where it is known for its long extensive
	views of predominantly undeveloped rural landscape of
	irregular fields.
Conservation interest	The view does not fall within any conservation area.
Recreational value	It can be viewed from the route following Peddars Way
	which is popular for residents and visitors who will be
	exploring on foot, by bike or by car passing by. This links
	up with the Norfolk Coastal Path.
Rarity	The view is not necessarily rare within the character area,
	but it is special for its contribution to the strong tranquillity
	and value of this undeveloped rolling landscape. It also is
	one of the only views from the village where you can see
	the sea in the distance.
What is the view	This view is a key example of the rolling open farmland
representative of?	character area designated to the village within the local
	character area and protected through the National
	Landscape designation. It illustrates that Ringstead is a
	series of settlements this being the most northerly. It also
	provides a good view of Ringstead Mill. A listed building
	dating from 1841, and unusually, formerly having six sails.
Perception of the	The perception of the view is of a rural and open arable
view?	land.
Are there any	None apart from the Mill having been an important rural
associations with the	business, and part of the village's economy until probably
view e.g. historic?	World War.
Map reference point	View 1 on Figure 3
· · ·	

⁵ National Planning Policy Framework (publishing.service.gov.uk)



View 2: To the north of Holme Road

Specific location of	Looking north of Holme Road from the edge of the arable
the viewpoint	land which is between both sides of the current residential
	development.
Description and	The view to the north across open arable land to the coast
purpose	between Top End Cottages at the junction with Hunstanton

	Dead and Wigh Street and the your of former council
	Road and High Street and the row of former council
	houses.
Direction of the view	North
It the view publicly	Yes
accessible?	
Quality of the view –	View is looking over open arable land towards the Tower
condition	Mill which is a listed building.
Planning history	None
Scenic quality of the	The quality of the view is conserved under the Norfolk
view	Coast National Landscape and is considered to be Rolling
	Open Farmland.
Does this view fall	The view falls within the Norfolk Coast National Landscape
within any landscape	which conserves the protection of natural features and
designations e.g.,	distinctive characteristics of the countryside ⁶ . As the NPPF
National Landscape ?	(2021) Para 176 ⁷ confirms National Landscape S have
	equal status to national parks in terms of their landscape
	quality so should be given great weight in conserving and
	enhancing the beauty of the views.
What national and	This view falls within the National Character Area: 76 North
local character area	West Norfolk which has a very open rolling topography. It
type does this view	is very important for agriculture with large scale arable and
fall within?	grassland landscape.
	This view falls within the local character area Rolling Open
	Farmland (ROF), where it is known for its long extensive
	views of predominantly undeveloped rural landscape of
	irregular fields.
Conservation interest	The view does not fall within any conservation area.
	However, is looking towards the Tower Mill which is a
	Grade II listed building.
Recreational value	It can be viewed from the route following Peddars Way
	which is popular for residents and visitors who will be
	exploring on foot, by bike or by car passing by. This links
	up with the Norfolk Coastal Path.
Rarity	The view is not necessarily rare within the character area,
	but it is special for its contribution to the strong tranquility
	and value of this undeveloped rolling landscape.
	and faide of this and folloped forming landscape.

 ⁶ <u>Planning and Development on the Norfolk Coast - Norfolk Coast Partnership (norfolkcoastaonb.org.uk)</u>
⁷ <u>National Planning Policy Framework (publishing.service.gov.uk)</u>

What is the view	This view is a key example of the rolling open farmland
representative of?	character area designated to the village within the local
	character area and protected through the National
	Landscape designation. I
Perception of the	The perception of the view is of a rural and open arable
view?	land.
Are there any	Again, the view of the Mill formerly an important part of the
associations with the	village's rural economy.
view e.g. historic?	
Map reference point	View 2 on Figure 3









Specific location of	Widespread views from the South of Holme Road next to
the viewpoint	the bus shelter.
Description and	The view shows the spectacular landscape and rolling
purpose	landscape for miles in the distance. It is made up of rough
	pasture and arable land and emphasizes the open aspect of
	the landscape.
Direction of the view	South
It the view publicly	Yes
accessible?	
Quality of the view –	View is looking over open arable land.
condition	
Planning history	None
Scenic quality of the	It illustrates the fact that Ringstead is a series of
view	settlements. The quality of the view is conserved under the
	Norfolk Coast National Landscape and is considered to be
	Rolling Open Farmland.
Does this view fall	The view falls within the Norfolk Coast National Landscape
within any landscape	which conserves the protection of natural features and
	distinctive characteristics of the countryside ⁸ . As the NPPF

⁸ Planning and Development on the Norfolk Coast - Norfolk Coast Partnership (norfolkcoastaonb.org.uk)

designations e.g.,	(2021) Para 176 ⁹ confirms National Landscape S have
National Landscape ?	equal status to national parks in terms of their landscape
	quality so should be given great weight in conserving and
	enhancing the beauty of the views.
What national and	This view falls within the National Character Area: 76 North
local character area	West Norfolk which has a very open rolling topography. It
type does this view	is very important for agriculture with large scale arable and
fall within?	grassland landscape.
	This view falls within the local character area Rolling Open
	Farmland (ROF), where it is known for its long extensive
	views of predominantly undeveloped rural landscape of
	irregular fields.
Conservation interest	The viewpoint falls partly within the Ringstead conservation
	area.
Recreational value	It can be viewed from the route following Peddars Way
	which is popular for residents and visitors who will be
	exploring on foot, by bike or by car passing by. This links
	up with the Norfolk Coastal Path.
Rarity	The view is not necessarily rare within the character area,
	but it is special for its contribution to the strong tranquillity
	and value of this undeveloped rolling landscape.
What is the view	This view is a key example of the rolling open farmland
representative of?	character area designated to the village within the local
•	character area and protected through the National
	Landscape designation.
Perception of the	The perception of the view is of a rural and open arable
view?	land.
Are there any	Not known.
associations with the	
view e.g. historic?	
Map reference point	View 3 on Figure 3

⁹ National Planning Policy Framework (publishing.service.gov.uk)

View 4: West from Gedding's Farm







Specific location of	Views from West of Gedding's Farm along the High Street
the viewpoint	
Description and	The view shows the spectacular landscape in the distance.
purpose	It is made up of rough pasture and arable land and
	emphasizes the open aspect of the landscape.
Direction of the view	East
It the view publicly	Yes
accessible?	
Quality of the view –	View is looking over open arable land. Also crossing into
condition	similar views from View 3.
Planning history	None
Scenic quality of the	It illustrates the fact that Ringstead is a series of
view	settlements. The quality of the view is conserved under the
	Norfolk Coast National Landscape and is considered to be
	Rolling Open Farmland.
Does this view fall	The view falls within the Norfolk Coast National Landscape
within any landscape	which conserves the protection of natural features and
designations e.g.,	distinctive characteristics of the countryside ¹⁰ . As the NPPF
National Landscape ?	(2021) Para 176 ¹¹ confirms National Landscape S have
	equal status to national parks in terms of their landscape
	quality so should be given great weight in conserving and
	enhancing the beauty of the views.
What national and	This view falls within the National Character Area: 76 North
local character area	West Norfolk which has a very open rolling topography. It

 ¹⁰ <u>Planning and Development on the Norfolk Coast - Norfolk Coast Partnership (norfolkcoastaonb.org.uk)</u>
¹¹ <u>National Planning Policy Framework (publishing.service.gov.uk)</u>

	· · · · · · · · · · · · · · · · · · ·
type does this view	is very important for agriculture with large scale arable and
fall within?	grassland landscape.
	This view falls within the local character area Rolling Open
	Farmland (ROF), where it is known for its long extensive
	views of predominantly undeveloped rural landscape of
	irregular fields.
Conservation interest	The viewpoint falls partly within the Ringstead conservation
	area.
Recreational value	It can be viewed from the route following Peddars Way
	which is popular for residents and visitors who will be
	exploring on foot, by bike or by car passing by. This links
	up with the Norfolk Coastal Path.
Rarity	The view is not necessarily rare within the character area,
	but it is special for its contribution to the strong tranquillity
	and value of this undeveloped rolling landscape.
What is the view	This view is a key example of the rolling open farmland
representative of?	character area designated to the village within the local
	character area and protected through the National
	Landscape designation.
Perception of the	The perception of the view is of a rural and open arable
view?	land.
Are there any	Not known.
associations with the	
view e.g. historic?	
Map reference point	View 4 on Figure 3



View 5: East from south of Gedding's Farm

Specific location of	East from south of Gedding's Farm.
the viewpoint	
Description and	Looking west of the High Street through the open bit of
purpose	arable land just south of the Great Ringstead Village sign.
	The view is across open arable land towards the dense
	woods of Hunstanton Park.
Direction of the view	West
It the view publicly	Yes
accessible?	
Quality of the view –	View is looking over open arable land.
condition	
Planning history	None
Scenic quality of the	It illustrates the fact that Ringstead is a series of
view	settlements. The quality of the view is conserved under the
	Norfolk Coast National Landscape and is considered to be
	Rolling Open Farmland.
Does this view fall	The view falls within the Norfolk Coast National Landscape
within any landscape	which conserves the protection of natural features and
designations e.g.,	distinctive characteristics of the countryside ¹² . As the NPPF
National Landscape ?	(2021) Para 176 ¹³ confirms National Landscape S have
	equal status to national parks in terms of their landscape
	quality so should be given great weight in conserving and
	enhancing the beauty of the views.
What national and	This view falls within the National Character Area: 76 North
local character area	West Norfolk which has a very open rolling topography. It
type does this view	is very important for agriculture with large scale arable
fall within?	landscape.
	This view falls within the local character area Rolling Open
	Farmland (ROF), where it is known for its long extensive
	views of predominantly undeveloped rural landscape of
	irregular fields.
Conservation interest	The viewpoint falls with the Ringstead conservation area
	and faces the direction of the Registered Parks and
	Gardens.
Recreational value	It can be viewed from the route following Peddars Way
	which is popular for residents and visitors who will be

 ¹² <u>Planning and Development on the Norfolk Coast - Norfolk Coast Partnership (norfolkcoastaonb.org.uk)</u>
¹³ <u>National Planning Policy Framework (publishing.service.gov.uk)</u>

	exploring on foot, by bike or by car passing by. This links up with the Norfolk Coastal Path.
	•
Rarity	The view is not necessarily rare within the character area,
	but it is special for its contribution to the strong tranquillity
	and value of this undeveloped rolling landscape.
What is the view	This view is a key example of the rolling open farmland
representative of?	character area designated to the village within the local
	character area and protected through the National
	Landscape designation. I
Perception of the	The perception of the view is of a rural and open arable
view?	land.
Are there any	It illustrates the extension of Hunstanton Park into Ringstead
associations with the	in the 18 th and 19 th centuries
view e.g. historic?	
Map reference point	View 5 on Figure 3

View 6: South side of Foundry Lane





Specific location of	Foundry Lane
•	
the viewpoint	
Description and	This provides a view to the south across open pasture land
purpose	and across the bottom of the valley towards the woods
	along the ridge dividing Ringstead from Sedgeford.
Direction of the view	Southwest
It the view publicly	Yes
accessible?	
Quality of the view –	View is looking over open pastureland.
condition	
Planning history	None
Scenic quality of the	The quality of the view is conserved under the Norfolk
view	Coast National Landscape and is considered to be Rolling
	Open Farmland.
Does this view fall	The view falls within the Norfolk Coast National Landscape
within any landscape	which conserves the protection of natural features and
designations e.g.,	distinctive characteristics of the countryside ¹⁴ . As the NPPF
National Landscape ?	(2021) Para 176 ¹⁵ confirms National Landscape s have
	equal status to national parks in terms of their landscape
	quality so should be given great weight in conserving and
	enhancing the beauty of the views.
What national and	This view falls within the National Character Area: 76 North
local character area	West Norfolk which has a very open rolling topography. It

 ¹⁴ <u>Planning and Development on the Norfolk Coast - Norfolk Coast Partnership (norfolkcoastaonb.org.uk)</u>
¹⁵ <u>National Planning Policy Framework (publishing.service.gov.uk)</u>

type does this view	is very important for agriculture with large scale arable and
fall within?	grassland landscape.
	This view falls within the local character area Rolling Open
	Farmland (ROF), where it is known for its long extensive
	views of predominantly undeveloped rural landscape of
	irregular fields.
Conservation interest	The view falls within Ringstead conservation area.
Recreational value	
Rarity	The view is not necessarily rare within the character area,
	but it is special for its contribution to the strong tranquillity
	and value of this undeveloped rolling landscape.
What is the view	This view is a key example of the rolling open farmland
representative of?	character area designated to the village within the local
	character area and protected through the National
	Landscape designation. I
Perception of the	The perception of the view is of a rural and open pasture
view?	and arable land.
Are there any	Not known.
associations with the	
view e.g. historic?	
Map reference point	View 6 on Figure 3







Specific location of	To the south of Docking Road just off the junction turning
the viewpoint	towards the High Street looking from the footpath through
	the gap of the widespread view.
Description and	It provides a view across pastureland across the bottom of
purpose	the valley towards the woods along the ridge dividing
	Ringstead from Sedgeford. It also looks over the
	widespread views of the National Landscape landscape.
Direction of the view	South, Southeast and Southwest
It the view publicly	Yes, you can see this view from standing on the grassy area
accessible?	just next to the footpath which follows the Peddars Way
	route. This is east of the High Street junction along Docking
	Road.
Quality of the view –	View is looking over open arable land.
condition	
Planning history	None
Scenic quality of the	It illustrates further that Ringstead is a series of settlements.
view	This separates the High Street from the Lower End, a
	settlement around the junctions of Docking Road, Burnham
	Road, Foundry Lane and Peddars Way South being the
	most southerly settlement. The quality of the view is
	conserved under the Norfolk Coast National Landscape
	and is considered to be Rolling Open Farmland.
Does this view fall	The view falls within the Norfolk Coast National Landscape
within any landscape	which conserves the protection of natural features and
designations e.g.,	distinctive characteristics of the countryside ¹⁶ . As the NPPF
National Landscape ?	(2021) Para 176 ¹⁷ confirms National Landscape S have
	equal status to national parks in terms of their landscape
	quality so should be given great weight in conserving and
	enhancing the beauty of the views.
What national and	This view falls within the National Character Area: 76 North
local character area	West Norfolk which has a very open rolling topography. It
type does this view	is very important for agriculture with large scale arable and
fall within?	grassland landscape.
	This view falls within the local character area Rolling Open
	Farmland (ROF), where it is known for its long extensive

 ¹⁶ <u>Planning and Development on the Norfolk Coast - Norfolk Coast Partnership (norfolkcoastaonb.org.uk)</u>
¹⁷ <u>National Planning Policy Framework (publishing.service.gov.uk)</u>

	views of predominantly undeveloped rural landscape of
	irregular fields.
Conservation interest	The view does not fall within Ringstead conservation area.
Recreational value	None
Rarity	The view is not necessarily rare within the character area,
	but it is special for its contribution to the strong tranquillity
	and value of this undeveloped rolling landscape.
What is the view	This view is a key example of the rolling open farmland
representative of?	character area designated to the village within the local
	character area and protected through the National
	Landscape designation.
Perception of the	The perception of the view is of rural and open pasture and
view?	arable land.
Are there any	Not known.
associations with the	
view e.g. historic?	
Map reference point	View 7 on Figure 3



View 8: North from Peddars Way South

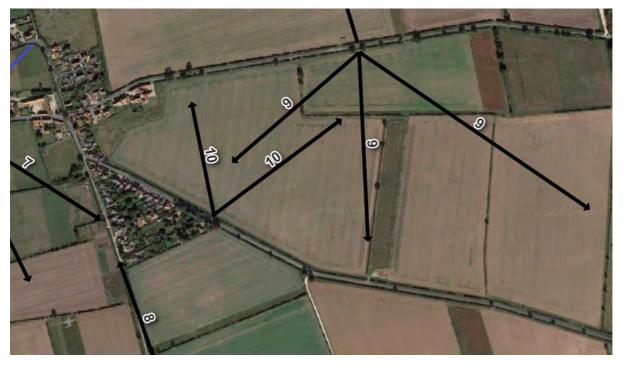
Specific location of	Looking North along Peddars Way South
the viewpoint	
Description and	This provides a northern view of Ringstead. Offering a
purpose	whole panorama across the valley with the church and
	Tower Mill on the skyline, and possibly the sea beyond.
Direction of the view	North
It the view publicly	Yes
accessible?	
Quality of the view –	View is looking towards Ringstead. Considered to be a
condition	good quality view.
Planning history	None
Scenic quality of the	This view is scenic by allowing people to be able to
view	admire the beauty of Ringstead in its entirety. The quality of
	the view is conserved under the Norfolk Coast National
	Landscape and is considered to be Rolling Open
	Farmland.
Does this view fall	The view falls within the Norfolk Coast National Landscape
within any landscape	which conserves the protection of natural features and
designations e.g.,	distinctive characteristics of the countryside ¹⁸ . As the NPPF
National Landscape ?	(2021) Para 176 ¹⁹ confirms National Landscape S have
	equal status to national parks in terms of their landscape
	quality so should be given great weight in conserving and
	enhancing the beauty of the views.
What national and	This view falls within the National Character Area: 76 North
local character area	West Norfolk which has a very open rolling topography. It
type does this view fall within?	is very important for agriculture with large scale arable and grassland landscape.
	This view falls within the local character area Rolling Open
	Farmland (ROF), where it is known for its long extensive
	views of predominantly undeveloped rural landscape of
	irregular fields.
Conservation interest	The view falls across much of Ringstead conservation area,
	but the standpoint does not fall within Ringstead
	conservation area.
Recreational value	The community and visitors can walk up Peddars Way
	South to admire the view of Ringstead. It is also a good

 ¹⁸ <u>Planning and Development on the Norfolk Coast - Norfolk Coast Partnership (norfolkcoastaonb.org.uk)</u>
¹⁹ <u>National Planning Policy Framework (publishing.service.gov.uk)</u>

	introduction to the village for long-distance walkers
	approaching from the south along Peddars Way.
Rarity	The view is not necessarily rare within the character area,
	but it is special for its contribution to the strong tranquillity
	and value of this rolling landscape.
What is the view	This view is a key example of being at a higher point within
representative of?	the rolling open farmland character area designated to the
	village within the local character area and protected
	through the National Landscape designation.
Perception of the	The perception of the view is of rural and open arable land
view?	followed by the rural identity of the village.
Are there any	It's along an unimproved historic Roman road.
associations with the	
view e.g. historic?	
Map reference point	View 8 on Figure 3

View 9: South from Burnham Road towards Docking Road






Specific location of	South from Burnham Road towards Docking Road.
the viewpoint	
Description and	This provides a view to the east of open pasture and arable
purpose	land.
Direction of the view	South
It the view publicly	Yes
accessible?	

Quality of the view –	View is looking over open arable land from different
condition	angles.
	None
Planning history	
Scenic quality of the	These views given an impression of the linear development
view	of the settlement. The quality of the view is conserved
	under the Norfolk Coast National Landscape and is
	considered to be Rolling Open Farmland.
Does this view fall	The view falls within the Norfolk Coast National Landscape
within any landscape	which conserves the protection of natural features and
designations e.g.,	distinctive characteristics of the countryside ²⁰ . As the NPPF
National Landscape ?	(2021) Para 176 ²¹ confirms National Landscape s have
	equal status to national parks in terms of their landscape
	quality so should be given great weight in conserving and
	enhancing the beauty of the views.
What national and	This view falls within the National Character Area: 76 North
local character area	West Norfolk which has a very open rolling topography. It
type does this view	is very important for agriculture with large scale arable and
fall within?	grassland landscape.
	This view falls within the local character area Rolling Open
	Farmland (ROF), where it is known for its long extensive
	views of predominantly undeveloped rural landscape of
	irregular fields.
Conservation interest	The view does not fall within Ringstead conservation area.
Recreational value	None
Rarity	The view is not necessarily rare within the character area,
	but it is special for its contribution to the strong tranquillity
	and value of this undeveloped rolling landscape.
What is the view	This view is a key example of the rolling open farmland
representative of?	character area designated to the village within the local
	character area and protected through the National
	Landscape designation.
Perception of the	The perception of the view is of a rural and open pasture
view?	and arable land.
Are there any	Not known.
associations with the	
view e.g. historic?	
Map reference point	View 9 on Figure 3

²⁰ <u>Planning and Development on the Norfolk Coast - Norfolk Coast Partnership (norfolkcoastaonb.org.uk)</u>

²¹ National Planning Policy Framework (publishing.service.gov.uk)

View 10: Northeast from Docking Road looking towards Burnham Road



Specific location of	Docking Road looking Northeast towards Burnham Road
the viewpoint	
Description and	A view across open arable land to the north and viewed
purpose	from the south showing the wide-open views across this
	part of the village.
Direction of the view	Northeast
It the view publicly	Yes
accessible?	
Quality of the view –	View is looking over open arable land.
condition	
Planning history	None
Scenic quality of the	The view illustrates the open nature of the landscape. The
view	quality of the view is conserved under the Norfolk Coast
	National Landscape and is considered to be Rolling Open
	Farmland.
Does this view fall	The view falls within the Norfolk Coast National Landscape
within any landscape	which conserves the protection of natural features and
	distinctive characteristics of the countryside ²² . As the NPPF

²² <u>Planning and Development on the Norfolk Coast - Norfolk Coast Partnership (norfolkcoastaonb.org.uk)</u>

designations e.g.,	(2021) Para 176 ²³ confirms National Landscape S have
National Landscape ?	equal status to national parks in terms of their landscape
	quality so should be given great weight in conserving and
	enhancing the beauty of the views.
What national and	This view falls within the National Character Area: 76 North
local character area	West Norfolk which has a very open rolling topography. It
type does this view	is very important for agriculture with large scale arable and
fall within?	grassland landscape.
	This view falls within the local character area Rolling Open
	Farmland (ROF), where it is known for its long extensive
	views of predominantly undeveloped rural landscape of
	irregular fields.
Conservation interest	The view does not fall within Ringstead conservation area.
Recreational value	None
Rarity	The view is not necessarily rare within the character area,
	but it is special for its contribution to the strong tranquillity
	and value of this undeveloped rolling landscape.
What is the view	This view is a key example of the rolling open farmland
representative of?	character area designated to the village within the local
	character area and protected through the National
	Landscape designation.
Perception of the	The perception of the view is of rural and open arable land.
view?	
Are there any	Not known.
associations with the	
view e.g. historic?	

²³ National Planning Policy Framework (publishing.service.gov.uk)







Specific location of	Along Burnham Road
the viewpoint	
Description and	A view across open arable land towards Blue Stone Farm
purpose	looking to the north showing the wide-open views across
	this part of the village.
Direction of the view	North
	Yes
It the view publicly	res
accessible?	
Quality of the view –	View is looking over open arable land.
condition	
Planning history	
Scenic quality of the	The view illustrates the open nature of the landscape and
view	offers a view of one of the farmsteads formed following the
	1781 Enclosure Act in the midst of its fields, unlike the
	earlier farmhouses and buildings in the village. The quality
	of the view is conserved under the Norfolk Coast National
	Landscape and is considered to be Rolling Open
	Farmland.
Does this view fall	The view falls within the Norfolk Coast National Landscape
within any landscape	which conserves the protection of natural features and
designations e.g.,	distinctive characteristics of the countryside ²⁴ . As the NPPF
National Landscape ?	(2021) Para 176 ²⁵ confirms National Landscape s have
	equal status to national parks in terms of their landscape
	quality so should be given great weight in conserving and
	enhancing the beauty of the views.
What national and	This view falls within the National Character Area: 76 North
local character area	West Norfolk which has a very open rolling topography. It
type does this view	is very important for agriculture with large scale arable and
fall within?	grassland landscape.
	This view falls within the local character area Rolling Open
	Farmland (ROF), where it is known for its long extensive
	views of predominantly undeveloped rural landscape of
	irregular fields.
Conservation interest	The view does not fall within Ringstead conservation area.
Recreational value	None

²⁴ <u>Planning and Development on the Norfolk Coast - Norfolk Coast Partnership (norfolkcoastaonb.org.uk)</u>

²⁵ National Planning Policy Framework (publishing.service.gov.uk)

Rarity	The view is not necessarily rare within the character area,
	but it is special for its contribution to the strong tranquillity
	and value of this undeveloped rolling landscape.
What is the view	This view is a key example of the rolling open farmland
representative of?	character area designated to the village within the local
	character area and protected through the National
	Landscape designation.
Perception of the	The perception of the view is it a rural and open arable
view?	land.
Are there any	It provides a view of one of the farms built following of the
associations with the	Ringstead Enclosure Act in the centre of its fields, rather
view e.g. historic?	than in the village street, as earlier farms, many of which
	survive, had been.







Specific location of	Standing east from the entrance to Ringstead Downs
the viewpoint	looking towards the North towards the Church tower.
Description and	A view across the rural village which provides a view of the
purpose	church tower a landmark within the area.
Direction of the view	North
It the view publicly	Yes
accessible?	
Quality of the view –	View is looking over the rural land west of the historic built-
condition	up core of the village.
Planning history	None
Scenic quality of the	
view	
Does this view fall	The view falls within the Norfolk Coast National Landscape
within any landscape	which conserves the protection of natural features and
designations e.g.,	distinctive characteristics of the countryside ²⁶ . As the NPPF
National Landscape ?	(2021) Para 176 ²⁷ confirms National Landscape s have
	equal status to national parks in terms of their landscape
	quality so should be given great weight in conserving and
	enhancing the beauty of the views.
What national and	This view falls within the National Character Area: 76 North
local character area	West Norfolk which has a very open rolling topography.
type does this view	This view falls within the local character area Rolling Open
fall within?	Farmland (ROF).
Conservation interest	The view falls partly within Ringstead conservation area.
Recreational value	None
Rarity	The view is not necessarily rare within the character area,
	but it is special for its contribution to seeing the landmark
	of the village which is the church.
What is the view	This view illustrates the historic 'ribbon development' of the
representative of?	village behind the built-up strip to the church set back from
	the High Street.
Perception of the	The perception of the view is special to Ringstead.
view?	
Are there any	Not known.
associations with the	
view e.g. historic?	

 ²⁶ Planning and Development on the Norfolk Coast - Norfolk Coast Partnership (norfolkcoastaonb.org.uk)
²⁷ National Planning Policy Framework (publishing.service.gov.uk)